



Commercial Real Estate Services, Worldwide.

3633 8 Street SE Calgary, Alberta T2G 3A5 +1 403 984 9800

naiadvent.com

COMMERCIAL DEVELOPMENT LAND

Excellent Exposure & Prime Location

HWY 1 & 100 Street - Just East of Calgary City Limits

Calgary International Airport SADDLE RIDGE ational Stoney Trail NE HUNTINGTON HILLS TARADALE MARTINDALE CASTLERIDGE THORNCLIFFE FALCONRIDGE Conrich 100 Street HIGHLAND PARK NORTHEAST CALGARY MONTEREY P VISTA HEIGHTS SUNRIDGE MT PLEASANT 2 PINERIDGE Island Park MAYLAND HEIGHTS MARLBOROUGH EAU-CLAIRE Community of **Belvedere Downtown Calgary** FOREST LAWN FOREST 17Avenue SE Chestermere INGLEWOOD SOUTHVIEW **East Hills Shopping Centre** PARKHILL MEADOWLARK

FOR SALE | LAND

Location:

At the junction of
Trans-Canada HWY 1
and 100 Street

Amazing Exposure with

1/2 mile front on HWY 1

Traffic Counts:

30,880 VPD on HWY 1 2,370 VPD on 100 St

Land Size:

 $67.9 \pm Acres$

Current Zoning:

A-GEN

Agricultural, General District.

Proposed Zoning: ASP

Highway Business/ Commercial, Highway District

Water & Sewer

At property line

Legal Description

3,4 SW-29-24-28-W04M

List Price:

\$9,500,000 \$139,911.63 / Acre

For Detailed information please contact:

Jamie Coulter, Vice President/Partner 403-835-1535

icoulter@naiadvent.com

Brody Butchart, Senior Associate 403-389-7857 bbutchart@naiadvent.com Kaile Landry, Associate 403-669-3050 klandry@naiadvent.com



HIGHLIGHTS

LOCATION

- Located in the developing area just east of Calgary City limits. Property is within the Conrich Area Structure Plan
- Amazing Exposure with 1/2 mile front on Trans-Canada HWY 1 and easy accessed through a controlled intersection on Hwy1 and 100 Street.
- Subject property is part of a growing and thriving commercial and residential community with close proximity to various existing and future developments. As a result of its unique geography and access to major transportations systems, the area is poised to become a flagship Mixed Use location serving local and regional needs.
- Close proximity to community of Belvedere - destined to become one of Calgary's most sought after communities.



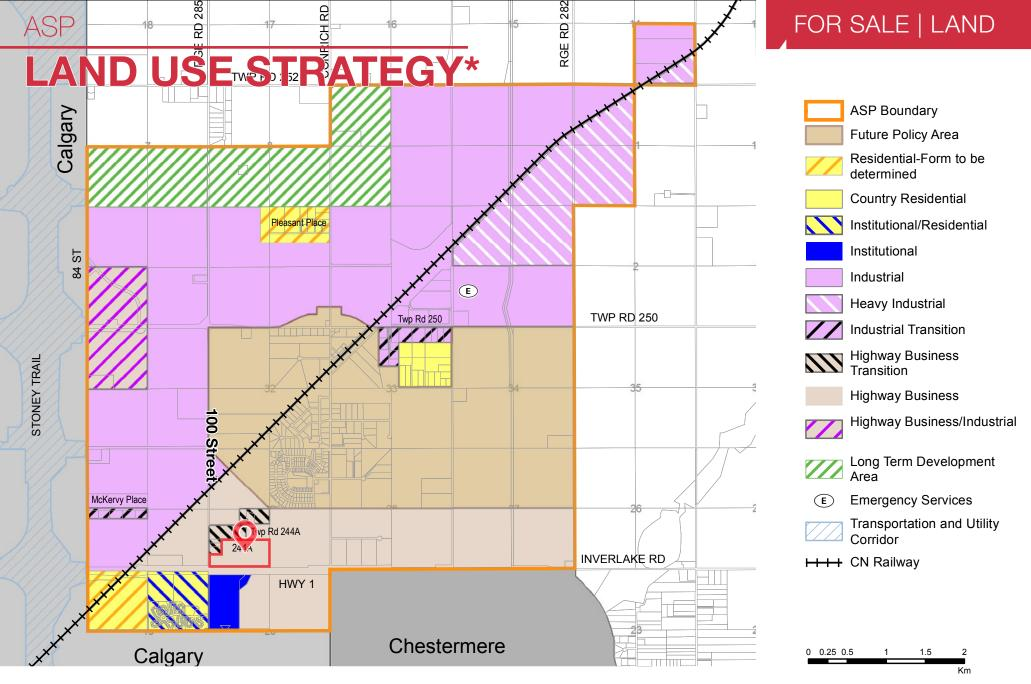


DRIVING TIMES AND DISTANCES

Calgary City Limits	1 min	1.6 km
Calgary City Centre	16 min	15 km
Stoney Trail NE	2 min	2 km
Calgary Airport	13 min	16 km
Chestermere, AB	5 min	5.6 km
Balzac, AB	21 min	27 km

For Detailed information please contact:





*Source: Conrich Area Structure Plan - Dated December 2018 and amended July, 2020.

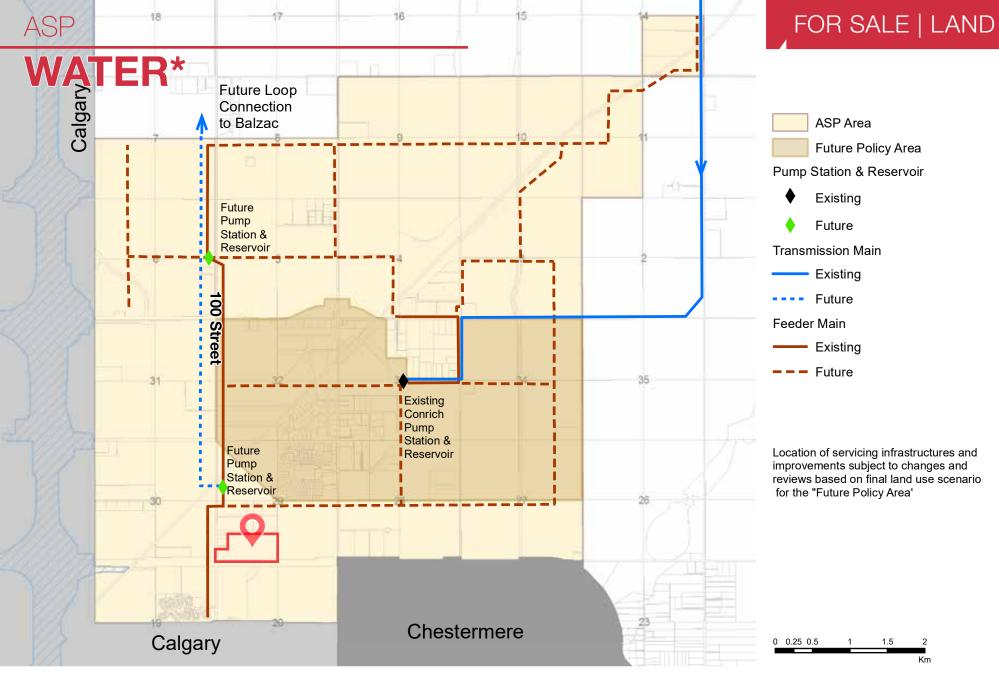
This map is conceptual in nature. No measurements or area calculations should be taken from this map.

For Detailed information please contact:

Jamie Coulter, Vice President/Partner 403-835-1535 jcoulter@naiadvent.com

Brody Butchart, Senior Associate 403-389-7857 bbutchart@naiadvent.com Kaile Landry, Associate 403-669-3050 klandry@naiadvent.com





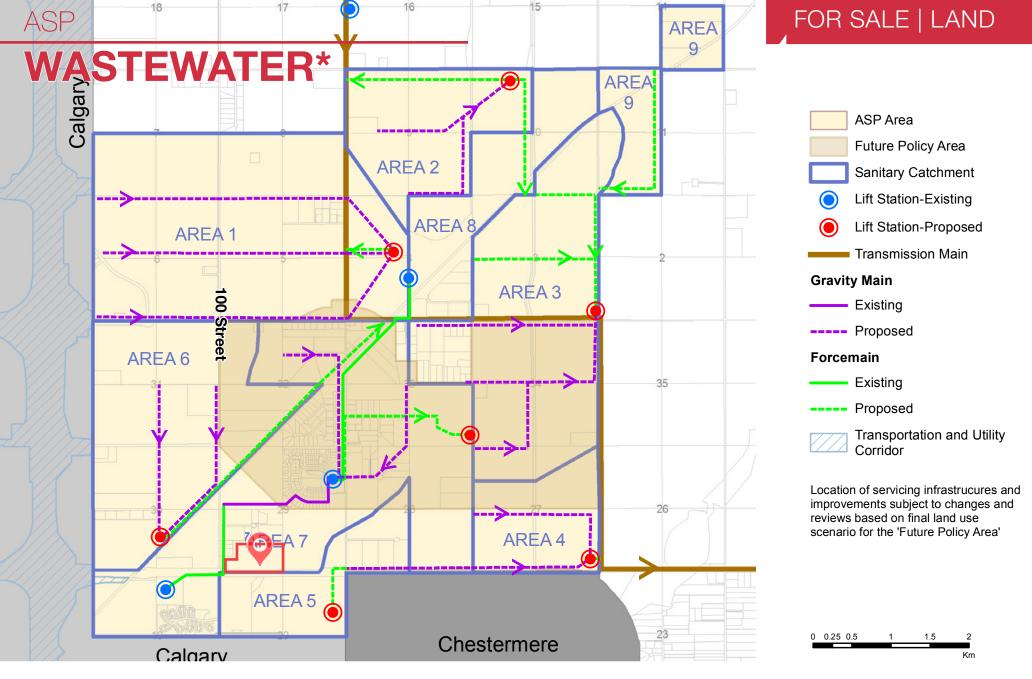
*Source: Conrich Area Structure Plan - Dated December 2018 and amended July, 2020.

This map is conceptual in nature. No measurements or area calculations should be taken from this map.

For Detailed information please contact:

Jamie Coulter, Vice President/Partner 403-835-1535 jcoulter@naiadvent.com Brody Butchart, Senior Associate 403-389-7857 bbutchart@naiadvent.com Kaile Landry, Associate 403-669-3050 klandry@naiadvent.com





*Source: Conrich Area Structure Plan - Dated December 2018 and amended July, 2020.

This map is conceptual in nature. No measurements or area calculations should be taken from this map.

For Detailed information please contact:

Jamie Coulter, Vice President/Partner 403-835-1535 jcoulter@naiadvent.com Brody Butchart, Senior Associate 403-389-7857 bbutchart@naiadvent.com Kaile Landry, Associate 403-669-3050 klandry@naiadvent.com

